© Author(s) 2020. CC BY 4.0 License.





Significant mass loss in the accumulation area of the Adamello glacier indicated by the chronology of a 46 m ice core

Daniela Festi^{1,2}, Margit Schwikowski ^{3,4,5}, Valter Maggi ^{6,7}, Klaus Oeggl ², Theo Manuel Jenk^{3,4}

5 Faculty of Sciences, Free University of Bozen-Bolzano, 37100 Bozen, Italy

²Department of Botany, University of Innsbruck, A-6020 Innsbruck, Austria

³Laboratory of Environmental Chemistry, Paul Scherrer Institute, CH-5232 Villigen PSI, Switzerland

⁴Oeschger Centre for Climate Change Research, University of Bern, CH-3012 Bern, Switzerland

⁵Department of Chemistry and Biochemistry, University of Bern, CH-3012 Bern, Switzerland

O ⁶Dipartimento di Scienze della Terra, Università Milano Bicocca, 20126 Milano, Italy

⁷National Institute of Nuclear Physics, Milano-Bicocca section, 20126 Milano, Italy

Correspondence to: Daniela Festi (Daniela.Festi.Dr@gmail.com)

Abstract. Dating glaciers is an arduous yet essential task in ice core studies, which becomes even more challenging when dating glaciers suffering from mass loss in the accumulation zone as result of climate warming. In this context, we dated a 46 m deep ice core from the Central Italian Alps retrieved in 2016 from the Adamello glacier in the locality Pian di Neve (3100 m a.s.l.). Here we present a timescale for the core obtained by integrating results from the analyses of the radionuclides ²¹⁰Pb and ¹³⁷Cs with annual layer counting derived from pollen and refractory black carbon concentrations. Our results clearly indicate that the surface of the glacier is older than the drilling date of 2016 by about 20 years and that the 46 m ice core reaches back to around 1944. Despite the severe mass loss affecting this glacier even in the accumulation zone, we show that it is possible to obtain a reliable timescale for such a temperate glacier. Our results are therefore very encouraging and open new perspectives on the potential of such glaciers as informative palaeoarchives.

Keywords: annual layer counting, pollen, black carbon, ²¹⁰Pb, temperate glacier, Alps

25 1 Introduction

15

30

Ice core studies from mid-latitude mountain glaciers are essential to infer recent climate variability and anthropogenic impact on a local scale, but they are challenging because these ice masses are, with the exception of very few sites, mostly represented by temperate- or polythermal-glaciers in the better case scenario. Notoriously, the ongoing climate warming is globally causing a progressive reduction in ice bodies (Zemp et al., 2015) and already seriously compromises the climatic and environmental signal embedded in the ice of the most thermally unstable glaciers (Zhang et al., 2015). Particularly because of the most recent strong warming, such ice masses may further experience years with negative mass balance even in the accumulation zone. This may cause a surface loss of annual layers, leaving the ice surface to be of unknown age at the time of sampling. The surface age is a major anchoring point for annual layer counting, and without that information dating of an ice core is further

50

55

60

70





35 complicated, yielding in the best case a floating chronology (Zhang et al., 2015). Because of meltwater percolation occurring in temperate glaciers, proxies such as soluble ions and stable isotopes can be disturbed, resulting useless for annual layer counting when the seasonality in the signal is lost. Thus, the current state of signal preservation in glaciers affected by the warming needs thorough testing, and an urge exists to retrieve these valuable archives of the past before they will be permanently compromised, or even completely vanished. To our knowledge, so far only few ice cores from temperate high elevation glaciers could successfully be dated (von Gunten et al., 1982; Kang et al., 2015; Pavlova et al., 2015; Kaspari et al., 2020; Gäggeler et al., 2020). Among them, an ice core from Silvretta Glacier (Eastern Alps, Switzerland; Pavlova et al., 2015).

In this frame, we investigated ADA16, a 46 m ice core drilled at the plateau Pian di Neve of the Adamello glacier (3100 m a.s.l., Italian Alps), located around 80 km south-west of the above mentioned Silvretta glacier. Ice temperatures at the nearby Alto dell'Ortles Glacier (3,859 m a.s.l.) indicated temperate ice with around 0°C from surface to a depth of 30 m, while the ice below was still cold with temperatures reaching -3°C close to bedrock at 74 m depth (Gabrielli et al., 2010). With Pian di Neve being located in the same region, affected by similar climatic conditions, but with a far larger ice thickness, it is reasonable to expect a similar trend in ice temperatures, with a cold deeper part. Seismic analyses confirmed the absence of melt water at the base of the glacier (Picotti et al., 2017). First encouraging results from the ADA16 core were reported by Di Stefano et al. (2019), who detected a distinct peak in 137 Cs activity, which was attributed to the maximum fallout from surface nuclear bomb testing in the year 1963 (32.0 \pm 0.3 m depth below surface). Another peak in 137 Cs at a depth of 9.5 m was hypothesised to reflect the signal of the 1986 Chernobyl accident.

Here, we present new records of pollen, refractory black carbon and ²¹⁰Pb from analyses performed on the ADA16 ice core. The term refractory black carbon (rBC) is used for black carbon (BC) measured by incandescence methods (Petzold et al., 2013). Pollen and rBC were selected because their concentrations were shown to be rather robust parameters in terms of signal preservation even under temperate ice conditions and the potential influence from melt water percolation. With the signal of seasonal variability at least reasonably preserved, they proved to be particularly useful for the counting of annual layers in temperate ice (Kaspari et al., 2020; Takeuchi at al., 2019; Festi et al., 2017; Pavlova et al., 2015). The main goal of our study was to establish a robust chronology for the ADA16 ice core by combining three independent dating methods, i.e. radiometric dating with ²¹⁰Pb, annual layer counting based on different proxies, and time markers identified by ¹³⁷Cs maxima.

2 Methods

65 2.1 Study site and ice core drilling

The Adamello is the largest glacier in Italy with an extension of 16,3 km² (Smiraglia and Diolaiuti, 2015), but located at a relative low elevation of 2500-3400 m a.s.l. (Figure 1) and currently affected by considerable mass loss (19% in the period 1983-2003, Maragno et al., 2009) with recent negative mass balance observed even in the accumulation zone. Available glacier mass balance data for the period 2011-2018 show a generally negative mass balance, with occasional slightly positive values in the accumulation zone in particularly favourable years (i.e. 20-30 cm w.e. at the Lobbia glacier in 2013 and 2104; data Meteotrentino.it). More generally, since the 1980s a decrease in snowfalls, snow cover depth and duration has been observed in the area, and it is possibly linked to the increase of air temperature (Bocchiola and Diolaiuti, 2010). The part where the bedrock is deepest below the current glacier surface was selected for ice core drilling; this is located in Pian di Neve, a vast central accumulation





plateau at 3,100 m a.s.l. There, a maximum ice thickness of 268±5 m was measured by means of geophysical techniques (Picotti et al., 2017).

The 46 m deep ice core ADA16 was drilled with an electromechanical drill from the 11th-13th of April 2016 in Pian di Neve (Geographic coordinate system WGS84: 10.52 E, 46.15 N). Prior to drilling, a 3.1 m trench was excavated, removing the fresh winter snow. Hence, drilling and accordingly sampling for the results presented in the following, started from this depth defined as the glacier surface. Drilling operations stopped at 46 m of depth due to wet conditions. Immediately after coring, the ice core was transported frozen to the Eurocold Lab facilities at the University of Milano Bicocca (Italy) were it was further preserved frozen at -30°C. There, ice core processing and cutting was performed in a -25°C cold room before samples were then shipped frozen to the individual laboratories for analysis.

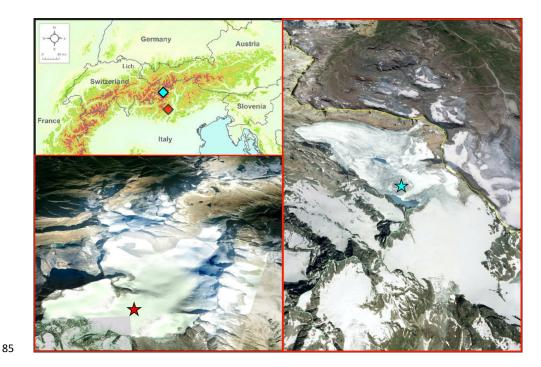


Figure 1. Map showing the locations of the Adamello (red) and Silvretta (blue) Glaciers (EUDEM from EEA EU) with ice core drilling sites (stars) indicated on the satellite images (© Google Maps).

2.2 Ice core stratigraphy

90

The visual stratigraphy was documented in the Eurocold Lab during ice core processing. The density was thereby determined by weighing (precision scale, ± 0.01 grams) of precisely cut ice sticks allowing for an exact determination of the volume (2 by 2 cm times length). The density profile indicates an abrupt snow/ice transition at about 4.5 m of depth (i.e. slightly below the starting depth of drilling at 3.1 m), where density shifts from around 0.6 g cm⁻³ to an average of ~0.9 g cm⁻³ (supplementary material, Figure S1). Hence, with a predominant density of 0.9 g cm⁻³, the core is entirely composed of ice, except for the small upper portion of fresh snow/firn. To account



105

110

115

125

130



for snow/firn densification, depth was converted from meter to meters water equivalent (w.e.) by multiplying with the density obtained from the fit shown in Figure S1.

The ice core was cut in 536 continuous samples for pollen analyses, with the uppermost 35 m cut at ~10 cm

2.3 Pollen and rBC analyses for annual layer counting

resolution and the deeper 10 m at a ~5 cm resolution. After pollen extraction (Festi et al., 2015, 2019), the complete content of each sample was quantified by manual counting of individually identified pollen and spores. Pollen and spore identification was performed by means of a light microscope at a magnification of 400x. For rBC analyses the ADA16 ice core was cut with a ~5 cm resolution in 914 continuous samples which were then placed into pre-cleaned vials and sent frozen to the Paul Scherrer Institute (PSI). The samples were analyzed at PSI in September 2018, following the method established by Wendl et al. (2014) and later slightly modified and improved as described in Osmont et al. (2018). In brief, ice samples were melted at room temperature and sonicated in an ultrasonic bath for 25 min before analysis by a Single Particle Soot Photometer (SP2, Droplet Measurement Technologies, USA) (Schwarz et al., 2006; Stephens et al., 2003) coupled with a jet nebulizer (APEX-Q, Elemental Scientific Inc., USA). External calibrations from 0.1 to 50 ppb (linear, R² > 0.999) were performed daily by preparing fresh dilutions of a BC standard (Aquadag®, Acheson Inc., USA). The liquid flow rate of the APEX-Q was monitored several times per day to avoid changes in the nebulizing efficiency. The instrumental blank was checked between every sample and kept below detection limit (<1 ppb rBC) by rinsing the setup with ultrapure water. Automated sample analysis was performed using a CETAC ASX-520 auto-sampler (CETAC Technologies, USA), programmed to measure each sample until 10000 rBC particles counts were reached with a limiting condition for the total sample measurement time (1 min < measurement time < 30 min). Between each sample the auto-sampler probe was rinsed with ultrapure water until the rBC signal returned to the baseline value (45 sec), and the sample take-up time prior to data acquisition was set to 1.75 min. A small systematic correction as a function of time was performed to account for the time dependent (elapsed time from sonication until analysis) effect from vial-wall adsorption and particle agglomeration.

120 2.4 ²¹⁰Pb analyses

²¹⁰Pb is a naturally occurring radionuclide. It forms in the atmosphere via radioactive decay of radon (222 Rn), which constantly emanates into the atmosphere from the Earth crust where it is produced by the decay of uranium (238 U). Often applied for nuclear dating of environmental samples such as lake sediments or peat bogs, 210 Pb, attached to aerosol particles, is deposited on glacier surfaces via scavenging with fresh snow. With a half-life of 22.3 years, it allows dating of ice cores over roughly one century. In the ADA16 ice core, 210 Pb activity was determined continuously throughout the core on 29 samples of increasing resolution from ~2 m in the top 20 m to ~1 m for the lower part of the ice core. Following an established method (Gäggeler et al., 1983; Gäggeler et al., 2020), 210 Pb activity was determined via the α-decay of its grand-daughter nuclide 210 Po. In brief, under reducing conditions, polonium was deposited onto the surface of a silver plate immersed into the melted sample. Therefore, ADA16 samples of 200 mL were acidified with 10 mL HCl_{conc} prior to melting. Then, 100 μL of a 209 Po standard with known activity was added as a tracer for the chemical yield. The solution was heated to 90°C for ~10 h and reducing conditions were established by bubbling SO₂ gas through the liquid for 3 min. A silver disk (6 mm diameter) was immersed into the continuously mixed liquid. After deposition, the activity on the disk was measured with an α-spectrometer (Enertec Schlumberger 7164) when placed opposite to a silicon semiconductor





detector, able to resolve the well separated α -decay energy lines of the ²⁰⁹Po standard and ²¹⁰Po sample (at 4.9 MeV and 5.3 MeV, respectively). To achieve a detection uncertainty of 1%, α -counting was ended after reaching 10000 counts. Chemical yields of ~70% were determined and the sample processing blank used for blank correction was less than 1 mBq kg⁻¹, similar to the system background (detection limit).

3 Results

145

150

155

160

165

170

140 3.1 Annual layer counting based on pollen and black carbon concentrations

Both, pollen and rBC concentrations show a marked seasonal signal, with 34 synchronous peaks occurring throughout the ADA16 ice core (Figure 2). The synchronicity of rBC and pollen maxima is striking, and a strong indication for the preservation of the seasonality of the signal.

Pollen and spores' maxima have an average concentration of 28 poll/mL, ranging from 2.2 to 120 poll/mL, while minima samples mostly contain no pollen at all (Figure 2, panel A). Extraction of the sub-seasonal signal was attempted according to Festi et al. (2015), performing a Principle Component Analyses (PCA) using all taxa present in more than ten samples. The PCA results showed that 96% of the variance is included in the first principle component, pointing to the fact that no sub-seasonal signal (i.e. spring, early and late summer) is preserved, and implying that a complete flowering year was condensed in a thin layer contained mostly in one sample. For this reason, we assume that each peak of pollen and spores concentration reflects one flowering year (February-September), while pollen free layers reflect the non-flowering season (October to January). Maxima in pollen and spores's concentration were therefore used to identify individual annual layers. In the pollen record, two exceptionally pollen rich layers stand out at 2.1 and 12.2 m w.e. depth, potentially representing a signal of multiple years condensed in one single layer caused by years of negative mass balance and enrichment of the pollen at the exposed surface.

The seasonal cycle observed for rBC at high altitudes, with summer maxima and minima during the winter season, is mainly controlled by enhanced thermal convection occurring more frequently in summer (Lavanchy et al., 1999). As for the pollen, maxima in rBC were thus similarly used to identify individual annual layers. In the ADA16 ice core, rBC concentrations vary from of 0.1 to ~100 ppb with three exceptional high peaks of ~180 ppb, ~230 ppb and ~770 ppb at 9.3 m w.e., 27.7 m w.e. and 30.1 m w.e. depth, respectively (Figure 2, panel B).

For the dating by annual layer counting (ALC) the year 1963 identified by the peak in ¹³⁷Cs at 27.1 m w.e. depth (32 m; Di Stefano et al., 2019) was used as a tie point, i.e. as the starting point for counting (Figure 2, panel A). Counting peaks of pollen and rBC towards the surface and the bottom, yields 34 layers in total (marked with an asterisk in Figure 2). By assigning multiple years (three) to the layer of exceptionally high pollen and spores concentration at 12.2 m w.e. depth, the year 1986 identified by the second peak in ¹³⁷Cs at 6.6 m w.e. (Di Stefano et al., 2019) is perfectly matched. Continuing counting pollen maxima all the way up to the glacier surface, a surface age of the core equal to 1993⁺⁰₋₃ was derived. The three years of uncertainty thereby account for a potential error when also assigning three years to the second pollen rich layer at 2.1 m w.e. depth. Although both pollen rich layers are comparable in their pollen concentration, some uncertainty is certainly justified also considering the fact that no exceptionally high peak in rBC was observed at this depth. In contrast to pollen production, anthropogenic rBC emissions show a downward trend beginning in the second half of the 20th century (Sigl et al., 2018), which might also explain the absence of an outstanding peak at 2.1 m w.e. dept.

In summary, the dating by ALC is very robust and strongly suggests the surface of the glacier to be considerably older than 2016, when the core was drilled. An age estimation for the bottom of the core cannot be inferred by





ALC because both, rBC and pollen concentrations were low below 36.3 m w.e. depth, corresponding to the year 1956.

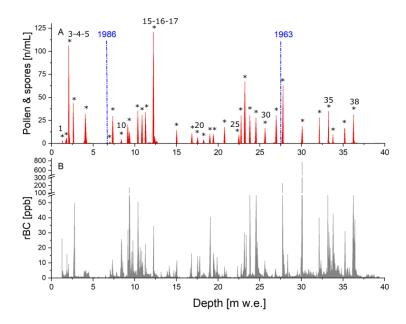


Figure 2 A) Pollen and spores' concentration; B) refractory black carbon (rBC) concentration in the ADA16 core. Blue lines indicate the ¹³⁷Cs horizons (Di Stefano and others, 2019), to which the absolute annual layer counting chronology is tied. Asterisks mark every peak of pollen and rBC considered to represent one or more years. Peaks are labelled starting from the top of the core with numbers from 1 to 38.

3.2 ²¹⁰Pb record

180

185

190

The environmental radionuclide ²¹⁰Pb proved to be a crucial tool in the dating of temperate glaciers in the past (Kang et al., 2015; Pavlova et al., 2015; Kaspari et al., 2020; Gäggeler et al., 2020). Here, ²¹⁰Pb was used as a third, independent dating tool. The Adamello ²¹⁰Pb ice core profile did not show a decrease in activity concentrations with increasing depth as it is typically observed and expected in glacier ice because of the increase in age and accordingly the related radioactive decay of ²¹⁰Pb (supplementary Figure S2). Further, a value of 692±31 mBq kg⁻¹ was observed in the upmost sample, which is much higher than the mean annual activity of 86 mBq kg⁻¹ observed in freshly deposited snow on glaciers in the European Alps (Gäggeler et al., 2020). While the low values of around 10-40 mBq kg⁻¹ below the surface sample suggest that ²¹⁰Pb has already decayed (T½ = 22.3 a), indicating the ice at this depth to be already several decades old, the high value in the uppermost sample suggests enrichment of the particle-bound ²¹⁰Pb in the surface layer. The ADA16 ²¹⁰Pb record strongly resembles the ²¹⁰Pb profile of the nearby Silvretta (SI) ice core drilled in 2011 (SI, 2930 m asl., Eastern Swiss Alps, Figure 1). In the



200

205

215

SI ice core, the 1963 nuclear bomb test horizon was identified by a peak in ³H found at 28.9 m w.e. depth (Pavlova et al., 2015). As shown in Figure 4, the SI depth scale was shifted by -1.8 m w.e. to match this time marker observed in both cores. By doing so, a reasonable alignment of the two ²¹⁰Pb profiles was achieved, both showing a very similar, characteristic pattern. The SI dating - based on ALC combined with local mass balance data and independently verified by ²¹⁰Pb (Pavlova et al., 2015) - was thus directly transferred to the ADA16 ice core. The resulting chronology exactly matches the presumed 1986 ¹³⁷Cs peak and is in very close agreement with the ADA16 dating by ALC described in Section 3.1 (Figure 4). This agreement and the resemblance of the ADA16 and SI ice core ²¹⁰Pb profiles shows, that accumulation rates at these two sites of relatively close proximity and similar altitudes are very comparable.

The chronology derived based on ^{210}Pb suggests that the surface ice at the Adamello drill site was formed in the year 1998 ± 3 . This agrees with the dating based on ALC (Sect. 3.1), again indicating a significant loss of annual layers at the glacier surface prior to the drilling date in 2016. Likewise, the high activity of 692 mBq kg^{-1} measured in the uppermost sample can only be explained by enrichment in the surface layer. Assuming a mean annual surface activity of 86 mBq kg^{-1} (see previous paragraph) and taking radioactive decay into account, this enrichment corresponds to the activity content of around 13 annual snow/firn layers being lost due to negative mass balance.

210 This represents a lower limit, since ²¹⁰Pb removal by drainage is likely, but cannot be quantified.

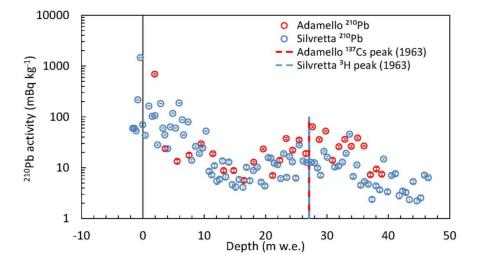


Figure 3. ²¹⁰Pb profiles of the ADA16-Adamello and Silvretta ice cores, aligned by shifting the Silvretta depth scale by -1.8 m w.e. to match the 1963 horizon observed in both cores.

4 Final Adamello chronology

The dating of the three independent dating methods (ALC, ²¹⁰Pb, ¹³⁷Cs) is in excellent agreement. The age-depth relationship is particularly reliable in the period between 1963 and 1986, where the precision of the ALC can be



225

230



evaluated in relation to the anchor points provided by the ¹³⁷Cs horizons, and where the ²¹⁰Pb timescale, which is tied to the 1963 ¹³⁷Cs peak only, freely matches the 1986 ¹³⁷Cs peak. Our results confirm previous findings that both pollen and BC are not severely influenced by percolating meltwater and that pollen grains tend to accumulate on the ablation surface and are not easily vertically displaced (Pavlova et al., 2015; Festi et al., 2017). We further conclude that even in a glacier heavily affected by summer ablation like the Adamello, a reliable age-depth relationship can still be obtained when working with a combination of dating methods (Figure 4). In the following the main results of this combined approach will be summarized:

Age of surface. The two, completely independent methods used to estimate the age of the surface layer delivered an age older than the drilling date of 2016 with 1993^{+0}_{-3} (ALC) and 1998 ± 3 (210 Pb), respectively. This points to the fact that a significant number of annual layers was lost due to negative local mass balance in recent times. Based on the good agreement and our confidence in the dating we can conclude that at least 20 years of snow accumulation have been lost over the past years.

Age of bottom of the core. Since ALC cannot be applied below 36 m w.e. due to the low rBC and pollen concentrations, our chronology for that part solely relies on the ²¹⁰Pb timescale, and reaches a maximum age of 1944±6.

Annual net snow accumulation rate for the period 1963-1986. As already discussed, our timescale is particularly reliable in the 24-year period between 1963 and 1986 corresponding to 20.45 m w.e., allowing to infer an average annual net snow accumulation rate of 0.85 m w.e. y⁻¹ (0.89 m w.e. y⁻¹ if accounting for layer thinning, see next paragraph). This value is consistent with net accumulation rates at other nearby glaciers, like the Ortles (0.85 m w.e. a⁻¹ 1963-2011; Gabrielli et al., 2016) and the Silvretta Glacier (0.9 m w.e. 1940-2010; Pavlova et al., 2015).

240

245

235

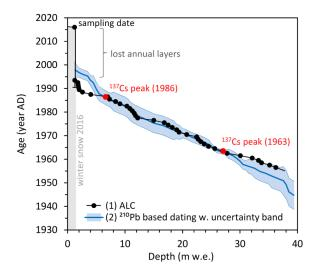


Figure 4. Synoptic graphic showing the ADA16 age-depth relationship independently derived from (1) ALC using pollen and rBC concentrations in combination with the distinct time markers from the nuclear accident of Chernobyl (1986) and the nuclear surface bomb testing maximum (1963) identified by peaks in ¹³⁷Cs activity and (2) based on ²¹⁰Pb (i.e. the age-depth scale with uncertainty of the Silvretta ice core transferred to ADA16, see text).



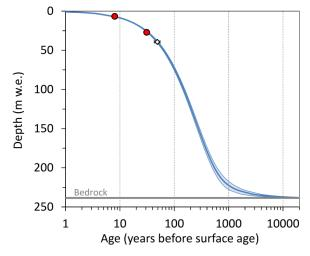
255

260



4.1 Modelling the age of Pian di Neve at bedrock

To roughly assess the potential age range accessible in the Adamello ice archive, the two-dimensional Dansgaard-Johnsen glacier flow model was applied (Dansgaard and Johnsen, 1969). For the resulting age-depth relationship shown in Figure 5, the accumulation rate was tuned for a best model-fit to the 1986 and 1963 137 Cs horizons. The glacier thickness was set to 265 m (238 m w.e.) which is the bedrock depth determined by ground penetrating radar measurements (Picotti et al., 2017). The bottom shear zone thickness was fixed to 10 ± 5 % of the glacier thickness, assumed to be a reasonable value for a temperate glacier (e.g. Kaspari et al., 2020). This is lower than the ~20 % typically observed for cold and polythermal high-elevation glaciers (e.g. Jenk et al., 2009; Uglietti et al., 2016; Gabrielli et al., 2016; Licciulli et al., 2020). The model nicely matches our bottom age estimate for the ADA16 core. The model returns an annual average accumulation rate of 0.89 ± 0.04 m w.e., and estimates 700-1100 years contained in the upper ~240 m (~220 m w.e.) with the potential for ice of several thousand years of age in the remaining 20 m below. It should be noted that the model is not well constrained with only two data points covering less than the upper one third of the entire glacier thickness. Therefore, these results can only be viewed as a crude estimate. However, although this result is a mere estimate, it is of high relevance in the perspective of an upcoming drilling campaign at Pian di Neve to retrieve ice cores down to bedrock.



265 Figure 5. Modelled age-depth relationship for ADA16 using the Dansgaard-Johnsen glacier flow model. Red dots show the 1986 and 1963 ¹³⁷Cs horizons used to fit the model. The estimated age at the bottom of the core is shown in addition but was not used for the tuning (open diamond). The shaded area indicates the 95% confidence interval.

5 Conclusions

Thanks to a combination of methods we succeeded in building a reliable timescale for the 46 m deep Adamello ice core ADA16, using ALC based on pollen and rBC, as well as the radioactive decay of ²¹⁰Pb and time markers identified by maxima in ¹³⁷Cs. According to the chronology we propose, the ADA16 ice core covers a period of



280



about 50 years from around 1944 to 1995 AD. All approaches used to estimate the age of the surface provided an age older than the drilling date of 2016, indicating the loss of about 20 years of snow accumulation at the Adamello drilling site of Pian di Neve (Italian Alps). Our results clearly bring forward the fact that recent warming does not only compromise signal preservation, but can lead to the loss of many years of recent accumulation preventing the use of the drilling date as anchor point for annual layer counting. Here, we demonstrated that establishing a chronology is nevertheless possible when using tracers in particulate form (pollen and spores, BC) or attached to particles (²¹⁰Pb), as they show to be least affected by melting. Finally, our results are encouraging and give confidence that a climatic and environmental signal could still be preserved particularly in the deeper layers of the Adamello glacier that, according to the Dansgaard-Johnsen glacier flow model we applied, could reach an age of several thousand years (6 kyr to >15 kyr). In these terms, our study becomes relevant on a global scale, as it opens new perspective on studying temperate glaciers and their potential as environmental and climatic paleoarchives.

6 Acknowledgements

285 This work is a contribution to the project CALICE- Calibrating biodiversity in glacier ice, a multidisciplinary program between the University of Innsbruck, the Free University of Bozen - Bolzano and the Fondazione Edmund Mach in San Michele, funded by the EVTZ/Austrian Science Fund (IPN 57-B22). This is the CALICEproject publication no. 2. We would like to thank all member of the CALICE scientific consortium, especially those who helped during the coring activities and the processing of the ice core. We are grateful to the ENEA 290 drilling team and the alpine guide Nicola Viotti (Guide Alpine Valsusa) for their excellent work during the coring campaign. Drilling has been possible thanks to a specific grant (POLLice) to FEM (Fondazione Edmund Mach) from the Autonomous Province of Trento (PAT) and logistic support (helicopter flights) provided by Dr. Ernesto Sanutuliana. Eurocold Lab activities were partially funded by the Italian Regional Affair Ministry. We would like to thank also the MUSE-Museum of Science of Trento for its support, in particular Christian Casarotto and Elena 295 Bertoni. Finally, a special thanks goes to Marco Filippazzi and Giovanni Baccolo for their precious assistance in processing the ice core samples at the Eurocold Facility, to Silvia Köchli from PSI for ²¹⁰Pb sample processing as well as to Dimitri Osmont, Anja Eichler, Sabina Brütsch and Susanne Haselbeck from PSI for rBC analysis.

7 Authors contribution

Daniela Festi performed pollen analyses on the ice and provided the pollen ALC together with Klaus Oeggl. Theo Jenk and Margit Schwikowski were responsible for BC and Pb-210 analyses and building the relative age-depth model. Valter Maggi was leader of the drilling campaign, coordinated ice core processing and cutting, and density measurements. All authors contributed actively writing the manuscript.

8 Reference list

300

Bocchiola, D., and Diolaiuti, G.: Evidence of climate change within the Adamello glacier of Italy, Theor. Appl.

Climatol., 100, 351–369, https://doi.org/10.1007/s00704-009-0186-x, 2010.

Dansgaard, W., and Johnsen, S. J.: A flow model and a time scale for the ice core from Camp Century, Greenland, J. Glaciol., 8(53), 215-223, 1969.





- 310 Di Stefano, E., Clemenza, M., Baccolo, G., Delmonte, B., and Maggi, V.: Cs contamination in the Adamello glacier: Improving the analytical method, J. Environ. Radioact., 208–209(August), 106039, https://doi.org/10.1016/j.jenvrad.2019.106039, 2019.
- Eichler, A., Schwikowski, M., Gaggeler, H. W., Furrer, V., Synal, H. A., Beer, J., Saurer, M., and Funk, M.:
 Glaciochemical dating of an ice core from upper Grenzgletscher (4200 m a.s.l.), J. Glaciol., 46(154), 507-515, 2000.
- Festi, D., Carturan, L., Kofler, W., dalla Fontana, G., de Blasi, F., Cazorzi, F., Bucher, E., Mair, V., Gabrielli, P., and Oeggl, K.: Linking pollen deposition and snow accumulation on the Alto dell'Ortles glacier (South Tyrol, Italy) for sub-seasonal dating of a firn temperate core, The Cryosphere, 11, 937–948, https://doi.org/10.5194/tc-11-937-2017, 2017.
 - Festi, D., Kofler, W., Bucher, E., Carturan, L., Mair, V., Gabrielli, P., and Oeggl, K.: A novel pollen-based method to detect seasonality in ice cores: A case study from the Ortles glacier, South Tyrol, Italy, J. Glaciol., 61(229), 815–824, https://doi.org/10.3189/2015JoG14J236, 2015.
 - Festi, D., Kofler, W., and Oeggl, K.: Comments on Brugger and others (2018) "A quantitative comparison of microfossil extraction methods from ice cores.", J. Glaciol., 65(250), 344–346, https://doi.org/10.1017/jog.2019.10, 2019.
- Gabrielli, P., Barbante, C., Bertagna, G., Bertó, M., Binder, D., Carton, A., Carturan, L., Cazorzi, F., Cozzi, G., Dalla Fontana, G., Davis, M., De Blasi, F., Dinale, R., Dragà, G., Dreossi, G., Festi, D., Frezzotti, M., Gabrieli, J., Galos, S. P., Ginot, P., Heidenwolf, P., Jenk, T. M., Kehrwald, N., Kenny, D., Magand, O., Mair, V., Mikhalenko, V., Lin, P. N., Oeggl, K., Piffer, G., Rinaldi, M., Schotterer, U., Schwikowski, M., Seppi, R., Spolaor, A., Stenni,
 B., Tonidandel, D., Uglietti, C., Zagorodnov, V., Zanoner, T., and Zennaro, P.: Age of the Mt. Ortles ice cores, the Tyrolean Iceman and glaciation of the highest summit of South Tyrol since the Northern Hemisphere Climatic Optimum, The Cryosphere, 10, 2779–2797, https://doi.org/10.5194/tc-10-2779-2016, 2016.
- Gabrielli, P., Carturan, L., Gabrieli, J., Dinale, R., Krainer, K., Hausmann, H., Davis, M., Zagorodnov, V. S., Seppi, R., Barbante, C., Dalla Fontana, G., Thompson, L. G.: Atmospheric warming threatens the untapped glacial archive of Ortles mountain, South Tyrol, J. Glaciol., 56(199), 843–853, https://doi.org/10.3189/002214310794457263, 2010.
- Gäggeler, H., Tobler, L., Schwikowski, M., & Jenk, T.: Application of the radionuclide 210Pb in glaciology an overview, J. Glaciol., 66(257), 447-456. doi:10.1017/jog.2020.19, 2020.
 - Gäggeler, H. W., von Gunten, H., Rossler, E., Oeshger, H., & Schotterer, U.: 210Pb- dating of cold alpine firn/ice cores from Colle Gnifetti, Switzerland, J. Glaciol., 29, 165-177, https://doi.org/10.3189/S0022143000005220, 1983.

330

© Author(s) 2020. CC BY 4.0 License.





Jenk, T. M., S. Szidat, D. Bolius, M. Sigl, H. W. Ga¨ggeler, L. Wacker, M. Ruff, C. Barbante, C. F. Boutron, and Schwikowski, M.: A novel radiocarbon dating technique applied to an ice core from the Alps indicating late Pleistocene ages, J. Geophys. Res., 114, D14305, doi:10.1029/2009JD011860, 2009.

355

- Kang, S., Wang F., Morgenstern U., Zhang Y., Grigholm B., Kaspari S., Schwikowski M., Ren J., Yao T., Qin D., and Mayewski, P.A.: Dramatic loss of glacier accumulation area on the Tibetan Plateau revealed by ice core tritium and mercury records, The Cryosphere, 9(3), 1213-1222, 2015.
- Kaspari, S. D., Pittenger, D., Jenk, T. M., Morgenstern, U., Schwikowski, M., Buenning, N., and Stott, L.: Twentieth century black carbon and dust deposition on South Cascade Glacier, Washington State, USA, as reconstructed from a 158-m-long ice core, J. Geophys. Res-Atmos., 125, e2019JD031126. https://doi.org/10.1029/2019JD031126, 2020.
- Lavanchy, V.M.H., Gäggeler H.W., Nyeki S., and Baltensperger, U.: Elemental carbon (EC) and black carbon (BC) measurements with a thermal method and an aethalometer at the high-alpine research station Jungfraujoch, Atmos. Environ., 33(17), 2759-2769, 1999.
 - Licciulli, C., Bohleber, P., Lier, J., Gagliardini, O., Hoelzle, M., and Eisen, O.: A full Stokes ice-flow model to assist the interpretation of millennial-scale ice cores at the high-Alpine drilling site Colle Gnifetti, Swiss/Italian Alps, J. Glaciol. 66, 35-48, DOI: https://doi.org/10.1017/jog.2019.82, 2020.
 - Maragno, D., Diolaiuti, G., D'agata, C., Mihalcea, C., Bocchiola, D., Bianchi, J., E., Riccardi, A., Smiraglia, C.: New evidence from Italy (Adamello Group, Lombardy) for analysing the ongoing decline of Alpine glaciers. Geogr. Fis. Din. Quaternaria, 32, 31-39, 2009.

375

370

- Osmont, D., Wendl, I. A., Schmidely, L., Sigl, M., Vega, C. P., Isaksson, E., and Schwikowski, M.: An 800-year high-resolution black carbon ice core record from Lomonosovfonna, Svalbard, Atmos. Chem. Phys., 18, 12777–12795, https://doi.org/10.5194/acp-18-12777-2018, 2018.
- Pavlova, P. A., Jenk, T. M., Schmid, P., Bogdal, C., Steinlin, C., & Schwikowski, M.: Polychlorinated biphenyls in a temperate Alpine glacier: effect of percolating meltwater on their distribution in glacier ice, Environ. Sci. Technol., 49(24), 14085-14091. https://doi.org/10.1021/acs.est.5b03303, 2015.
- Petzold, A., Ogren, J. A., Fiebig, M., Laj, P., Li, S. M., Baltensperger, U., Holzer-Popp, T., Kinne, S., Pappalardo,
 G., Sugimoto, N., Wehrli, C., Wiedensohler, A., and Zhang, X. Y.: Recommendations for reporting "black carbon" measurements, Atmos. Chem. Phys., 13, 8365-8379, 2013.
 - Picotti, S., Francese, R., Giorgi, M., Pettenati, F., and Carcione, J. M.: Estimation of glacier thicknesses and basal properties using the horizontal-to-vertical component spectral ratio (HVSR) technique from passive seismic data,
- 390 J. Glaciol., 63(238), 229–248, https://doi.org/10.1017/jog.2016.135, 2017.



410

420



Schwarz, J. P., Gao, R. S., Fahey, D. W., Thomson, D. S., Watts, L. A., Wilson, J. C., Reeves, J. M., Darbeheshti, M., Baumgardner, D. G., Kok, G. L., Chung, S. H., Schulz, M., Hendricks, J., Lauer, A., Karcher, B., Slowik, J. G., Rosenlof, K. H., Thompson, T. L., Langford, A. O., Loewenstein, M., and Aikin, K. C.: Single-particle measurements of midlatitude black carbon and light-scattering aerosols from the boundary layer to the lower stratosphere, J. Geophys. Res., 111, D16207, https://doi.org/10.1029/2006JD007076, 2006.

Sigl, M., Abram, N.J., Gabrieli, J., Jenk, T.M., Osmont, D., Schwikowski, M.: 19th century glacier retreat in the Alps preceded the emergence of industrial black carbon deposition on high-alpine glaciers, The Cryosphere, 12, 3311-3331, https://doi.org/10.5194/tc-12-3311-2018, 2018.

Smiraglia, C., and Diolaiuti G.: The New Italian Glacier Inventory, Bergamo Publ., 400 pp, 2015.

Takeuchi, N., Sera, S., Fujita, K., Aizen, V. B., and Kubota, J.: Annual layer counting using pollen grains of the
Grigoriev ice core from the Tien Shan Mountains, central Asia. Arctic, Antarctic, and Alpine Research, 51(1),
299–312, https://doi.org/10.1080/15230430.2019.1638202, 2019.

Stephens, M., Turner, N., and Sandberg, J.: Particle identification by laser-induced incandescence in a solid-state laser cavity, Appl. Optics, 42, 3726–3736, https://doi.org/10.1364/AO.42.003726, 2003

Uglietti, C., Zapf, A., Jenk, T.M., Sigl, M., Szidat, S., Salazar, G., and Schwikowski, M.: Radiocarbon dating of glacier ice: overview, optimisation, validation and potential. The Cryosphere, 10(6), 3091-3105, https://doi.org/10.5194/tc-10-3091-2016, 2016.

von Gunten, H.R., Rössler, E., and Gäggeler, H.,: Dating of ice cores from Vernagtferner (Austria) with fission
415 products and lead-210, Zeitschrift für Gletscherkunde und Glazialgeologie, 18(1), 37–45,
hdl:10013/epic.38455.d001, 1982.

Wendl, I. A., Menking, J. A., Färber, R., Gysel, M., Kaspari, S. D., Laborde, M. J. G., and Schwikowski, M.: Optimized method for black carbon analysis in ice and snow using the Single Particle Soot Photometer, Atmos. Meas. Tech., 7, 2667–2681, https://doi.org/10.5194/amt-7-2667-2014, 2014.

Zemp, M., Frey, H., Gärtner-Roer, I., Nussbaumer, S., Hoelzle, M., Paul, F., et al.: Historically unprecedented global glacier decline in the early 21st century, J. Glaciol., 61(228), 745-762. doi:10.3189/2015JoG15J017, 2015.

Zhang, Q., Kang, S., Gabrielli, P., Loewen, M., Schwikowski, M.: Vanishing high mountain glacial archives: challenges and perspectives, Environ. Sci. Technol. 49, 9499–9500, doi: 10.1021/acs.est.5b03066 2015.