The Cryosphere, 15, 4135–4143, 2021 https://doi.org/10.5194/tc-15-4135-2021 © Author(s) 2021. This work is distributed under the Creative Commons Attribution 4.0 License.





Significant mass loss in the accumulation area of the Adamello glacier indicated by the chronology of a 46 m ice core

Daniela Festi^{1,2}, Margit Schwikowski^{3,4,5}, Valter Maggi^{6,7}, Klaus Oeggl², and Theo Manuel Jenk^{3,4}

Correspondence: Daniela Festi (daniela.festi.dr@gmail.com)

Received: 9 November 2020 - Discussion started: 20 November 2020

Revised: 29 June 2021 - Accepted: 15 July 2021 - Published: 30 August 2021

Abstract. Dating glaciers is an arduous yet essential task in ice core studies, which becomes even more challenging when the glacier is experiencing mass loss in the accumulation zone as result of climate warming, leading to an older ice surface of unknown age. In this context, we dated a 46 m deep ice core from the Central Italian Alps retrieved in 2016 from the Adamello glacier in the locality Pian di Neve (3100 m a.s.l.). Here we present a timescale for the core obtained by integrating results from the analyses of the radionuclides ²¹⁰Pb and ¹³⁷Cs with annual layer counting derived from pollen and refractory black carbon concentrations. Our results clearly indicate that the surface of the glacier is older than the drilling date of 2016 by about 20 years and that the 46 m ice core reaches back to around 1944. For the period of 1995-2016 the mass balance at the drilling site (former accumulation zone) decreased on average of about 1 m w.e. a^{-1} compared to the period 1963–1986. Despite the severe mass loss affecting this glacier even in the former accumulation zone, we show that it is possible to obtain a reliable timescale for such a temperate glacier using black carbon and pollen seasonality in combination with radionuclides ²¹⁰Pb and ¹³⁷Cs. Our results are therefore very encouraging and open new perspectives on the potential of such glaciers as informative palaeoarchives.

1 Introduction

Ice core studies from mid-latitude mountain glaciers are essential to infer recent climate variability and anthropogenic impact on a regional scale, but they are challenging because these ice masses are, with the exception of very few sites, mostly represented by temperate, or polythermal glaciers, in the better-case scenario. Notoriously, the ongoing climate warming is globally causing a progressive reduction in ice bodies (Zemp et al., 2015) and already seriously compromises the climatic and environmental signal embedded in the ice of the most thermally unstable glaciers (Zhang et al., 2015). Particularly because of the most recent strong warming, such ice masses may further experience years with negative mass balance even in what had formerly been the accumulation zone. This may cause a surface loss of annual layers, leaving the ice surface to be of unknown age at the time of sampling. The surface age is a major anchoring point for annual layer counting, and without that information dating of an ice core is further complicated, yielding in the best case a floating chronology (Zhang et al., 2015). Because of meltwater percolation occurring in temperate glaciers, proxies such as soluble ions and stable isotopes can be disturbed, making annual layer counting impossible when the seasonality in the signal is lost (Eichler et al., 2001). Thus, the current state of signal preservation in glaciers affected by the warming needs thorough testing, and an urge exists to retrieve these valuable

¹Faculty of Sciences, Free University of Bozen-Bolzano, 37100 Bolzano, Italy

²Department of Botany, University of Innsbruck, 6020 Innsbruck, Austria

³Laboratory of Environmental Chemistry, Paul Scherrer Institute, 5232 Villigen PSI, Switzerland

⁴Oeschger Centre for Climate Change Research, University of Bern, 3012 Bern, Switzerland

⁵Department of Chemistry and Biochemistry, University of Bern, 3012 Bern, Switzerland

⁶Dipartimento di Scienze della Terra, Università Milano Bicocca, 20126 Milan, Italy

⁷National Institute of Nuclear Physics, Milano-Bicocca section, 20126 Milan, Italy

archives of the past before they are permanently compromised, or even completely vanish. To date, relatively few ice cores from temperate high-elevation glaciers have successfully been dated (von Gunten et al., 1982; Naftz et al., 1996; Kang et al., 2015; Pavlova et al., 2015; Neff et al., 2012; Kaspari et al., 2020; Gäggeler et al., 2020). Among them is an ice core from Silvretta Glacier (Eastern Alps, Switzerland; Pavlova et al., 2015).

In this frame, we investigated ADA16, a 46 m ice core drilled at the plateau Pian di Neve of the Adamello glacier (3100 m a.s.l., Italian Alps), located around 80 km south-west of the above-mentioned Silvretta Glacier. Ice temperatures at the nearby Alto dell'Ortles Glacier (3859 m a.s.l.) indicated temperate ice with around 0°C from surface to a depth of 30 m, while the ice below was still cold with temperatures reaching −3 °C close to bedrock at 74 m depth (Gabrielli et al., 2010). With Pian di Neve (3100 m a.s.l.) being located in the same region, affected by similar climatic conditions, but with a far larger ice thickness, a similar trend in ice temperatures - the presence of temperate ice in the upper part and colder ice temperatures below – is not unlikely. While seismic analyses do confirm the absence of meltwater at the base of the glacier (Picotti et al., 2017), temperate ice conditions are however likely to exist at greater depth compared to the Alto dell'Ortles Glacier considering their difference in altitude. First encouraging results from the ADA16 core were reported by Di Stefano et al. (2019), who detected a distinct peak in ¹³⁷Cs activity, which was attributed to the maximum fallout from surface nuclear bomb testing in the year 1963 $(32.0 \pm 0.3 \text{ m depth below surface})$. Another peak in ¹³⁷Cs at a depth of 9.5 m was hypothesized to reflect the signal of the 1986 Chernobyl accident.

Here, we present new records of pollen, refractory black carbon, and ²¹⁰Pb from analyses performed on the ADA16 ice core. The term refractory black carbon (rBC) is used for black carbon (BC) measured by incandescence methods (Petzold et al., 2013). Pollen and rBC were selected because their concentrations were shown to be rather robust parameters in terms of signal preservation even under temperate ice conditions and the potential influence from meltwater percolation. With the signal of seasonal variability at least reasonably preserved, they proved to be particularly useful for the counting of annual layers in temperate ice (Kaspari et al., 2020; Takeuchi at al., 2019; Festi et al., 2017; Pavlova et al., 2015; Nakazawa, 2004). Also, both Pb and Cs were found to be reasonably well preserved, i.e. not easily relocated or removed by percolating meltwater (Avak et al., 2018, 2019; also see Gäggeler et al., 2020 for ²¹⁰Pb specifically). The main goal of our study was to establish a robust chronology for the ADA16 ice core by combining three independent dating methods, i.e. radiometric dating with ²¹⁰Pb, annual layer counting based on different proxies, and time markers identified by ¹³⁷Cs maxima.

2 Methods

2.1 Study site and ice core drilling

The Adamello is the largest glacier in Italy with an extension of 16.3 km² (Smiraglia and Diolaiuti, 2015), and being located at a relative low elevation of 2500–3400 m a.s.l. (Fig. 1) it is currently affected by considerable area loss (19 % in the period 1983-2003, Maragno et al., 2009) with recent negative mass balance observed even in what can now be considered the former accumulation zone. This implies that the glacier has currently no persistent accumulation zone. Available glacier mass balance data for the period 2011-2018 show a generally negative mass balance in what is considered to be the former accumulation zone, with slightly positive values only observed for a few particularly favourable years (i.e. 0.2–0.3 m w.e. at the Lobbia glacier in 2013 and 2104; data http://Meteotrentino.it, last access: 5 September 2020). More generally, since the 1980s a decrease in snowfall, snow cover depth, and duration has been observed in the area, possibly linked to the increase in air temperature (Bocchiola and Diolaiuti, 2010). The part where the bedrock is deepest below the current glacier surface was selected for ice core drilling; this is located in Pian di Neve, a vast central accumulation plateau at 3100 m a.s.l. There, a maximum ice thickness of 268 ± 5 m was measured by means of geophysical techniques (Picotti et al., 2017). Although there is no direct information about the current ELA (equilibrium-line altitude), it is likely that the coring site is located below the current ELA (Žebre et al., 2021).

The 46 m deep ice core ADA16 was drilled with an electromechanical drill from the 11-13 April 2016 in Pian di Neve (Geographic coordinate system WGS84: 10.52° E, 46.15° N). Prior to drilling, a 3.1 m trench was excavated, removing the fresh winter snow. Hence, drilling and accordingly sampling for the results presented started from this depth defined as the glacier surface. Drilling operations stopped at 46 m of depth due to wet conditions from percolation/inflow of surface meltwater causing technical problems for mechanical drilling. Immediately after coring, the ice core was transported frozen to the Eurocold Lab facilities at the University of Milano-Bicocca (Italy), where it was further preserved at -30 °C. There, ice core processing and cutting was performed in a -25 °C cold room before samples were then shipped frozen to the individual laboratories for analysis.

2.2 Ice core stratigraphy

The visual stratigraphy was documented in the Eurocold Lab during ice core processing. The density was thereby determined by weighing (precision scale, $\pm 0.01\,\mathrm{g}$) of precisely cut ice cubes allowing for an exact determination of the volume (2 × 2 × 2 cm). The density profile indicates an abrupt snow–ice transition at about 4.5 m of depth (i.e. slightly be-

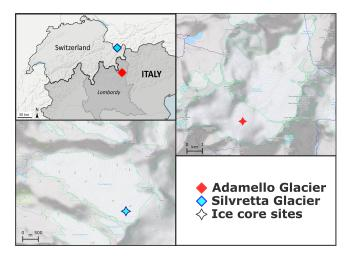


Figure 1. Map showing the locations of the Adamello (red diamond) and Silvretta (light-blue diamond) glaciers and respective zoom-in maps on ice core drilling sites: Adamello (red star) and Silvretta (blue star). All maps are north—up oriented.

low the starting depth of drilling at 3.1 m), where density shifts from around 0.6 g cm $^{-3}$ to an average of ~ 0.9 g cm $^{-3}$ (Supplement, Fig. S1). Hence, with a predominant density of 0.9 g cm $^{-3}$, the core is entirely composed of ice, except for the small upper portion of fresh snow/firn. To account for snow/firn densification, depth was converted from metre to metres water equivalent (w.e.) by multiplying with the density obtained from the fit shown in Fig. S1.

2.3 Pollen and rBC analyses for annual layer counting

The ice core was cut into 536 continuous samples for pollen analyses, with the uppermost 35 m cut at ~ 10 cm resolution and the deeper 10 m at a ~ 5 cm resolution. After pollen extraction (Festi et al., 2015, 2019), the complete content of each sample was quantified by manual counting of individually identified pollen and spores (palynomorphs). Pollen and spore identification was performed by means of a light microscope at a magnification of $400\times$.

For rBC analyses the ADA16 ice core was cut with a $\sim 5\,\mathrm{cm}$ resolution into 914 continuous samples which were then placed into pre-cleaned vials and sent frozen to the Paul Scherrer Institute (PSI). The samples were analysed at PSI in September 2018, following the method established by Wendl et al. (2014) and later slightly modified and improved as described in Osmont et al. (2018). In brief, ice samples were melted at room temperature and sonicated in an ultrasonic bath for 25 min before analysis by a Single Particle Soot Photometer (SP2, Droplet Measurement Technologies, USA) (Schwarz et al., 2006; Stephens et al., 2003) coupled with a jet nebulizer (APEX-Q, Elemental Scientific Inc., USA). External calibrations from 0.1 to 50 ppb (linear, $R^2 > 0.999$) were performed daily by preparing fresh dilutions of a BC standard (Aquadag[®], Acheson Inc., USA).

The liquid flow rate of the APEX-Q was monitored several times per day to avoid changes in the nebulizing efficiency. The instrumental blank was checked between every sample and kept below detection limit (< 1 ppb rBC) by rinsing the setup with ultrapure water. Automated sample analysis was performed using a CETAC ASX-520 auto-sampler (CETAC Technologies, USA), programmed to measure each sample until 10000 rBC particle counts were reached with a limiting condition for the total sample measurement time (1 min < measurement time < 30 min). Between each sample the auto-sampler probe was rinsed with ultrapure water until the rBC signal returned to the baseline value (45 s), and the sample take-up time prior to data acquisition was set to 1.75 min. A small systematic correction as a function of time was performed to account for the time-dependent (elapsed time from sonication until analysis) effect from vial-wall adsorption and particle agglomeration.

2.4 ²¹⁰Pb analyses

²¹⁰Pb is a naturally occurring radionuclide. It forms in the atmosphere via radioactive decay of radon (222Rn), which constantly emanates into the atmosphere from the Earth's crust where it is produced by the decay of uranium (²³⁸U). Often applied for nuclear dating of environmental samples such as lake sediments or peat bogs, ²¹⁰Pb, attached to aerosol particles, is deposited on glacier surfaces via scavenging with fresh snow. With a half-life of 22.3 years, it allows dating of ice cores over roughly one century. In the ADA16 ice core, ²¹⁰Pb activity was determined continuously throughout the core on 29 samples at increasing resolution from $\sim 2 \,\mathrm{m}$ in the top $20 \,\mathrm{m}$ to $\sim 1 \,\mathrm{m}$ for the lower part of the ice core. Following an established method (Gäggeler et al., 1983, 2020), ²¹⁰Pb activity was determined via the α -decay of its granddaughter nuclide ²¹⁰Po. In brief, under reducing conditions, polonium was deposited onto the surface of a silver plate immersed into the melted sample. Therefore, ADA16 samples of 200 mL were acidified with 10 mL HClconc prior to melting. Then, 100 µL of a ²⁰⁹Po standard with known activity was added as a tracer for the chemical yield. The solution was heated to 90 °C for ~ 10 h, and reducing conditions were established by bubbling SO₂ gas through the liquid for 3 min. A silver disk (6 mm diameter) was immersed into the continuously mixed liquid. After deposition, the activity on the disk was measured with an α -spectrometer (Enertec Schlumberger 7164) when placed opposite to a silicon semiconductor detector, able to resolve the well separated α -decay energy lines of the ²⁰⁹Po standard and ²¹⁰Po sample (at 4.9 and 5.3 MeV, respectively). To achieve a detection uncertainty of 1 %, α -counting was ended after reaching 10 000 counts. Chemical yields of \sim 70 % were determined, and the sample processing blank used for blank correction was less than 1 mBq kg^{-1} , similar to the system background (detection limit).

3 Results

3.1 Annual layer counting based on pollen and black carbon concentrations

Both palynomorphs and rBC concentrations show a marked seasonal signal, with 34 synchronous peaks occurring throughout the ADA16 ice core (Fig. 2). The synchronicity of rBC and pollen and spore maxima is striking and a strong indication of the preservation of the seasonality of the signal (Fig. 3).

Palynomorph maxima have an average concentration of 28 pollen per millilitre, ranging from 2.2 to 120 pollen per millilitre, while minima samples mostly contain no pollen and no spores at all (Fig. 2a). Extraction of the sub-seasonal signal was attempted according to Festi et al. (2015), performing a principle component analysis (PCA) using all taxa present in more than 10 samples. The PCA results showed that 96 % of the variance is included in the first principle component, pointing to the fact that no sub-seasonal signal (i.e. spring, early, and late summer) is preserved and implying that a complete flowering year was condensed into a thin layer contained mostly in one sample. For this reason, we assume that each peak of pollen and spores concentration reflects one flowering year (February–September), while palynomorph-free layers reflect the non-flowering season (October to January). Maxima in pollen and spores's concentration were therefore used to identify individual annual layers. In the pollen record, two layers exceptionally rich in palynomorphs stand out at 2.1 and 12.2 m w.e. depth, potentially representing a signal of multiple years condensed in one single layer caused by years of negative mass balance and enrichment of the pollen and spores at the exposed surface.

The seasonal cycle observed for rBC at high altitudes, with summer maxima and minima during the winter season, is mainly controlled by enhanced thermal convection occurring more frequently in summer (Lavanchy et al., 1999). As for the palynomorphs, maxima in rBC were thus similarly used to identify individual annual layers. In the ADA16 ice core, rBC concentrations vary from of 0.1 to \sim 100 ppb with three exceptional high peaks of \sim 180, \sim 230, and \sim 770 at 9.3, 27.7, and 30.1 m w.e. depth, respectively (Fig. 2b).

For the dating by annual layer counting (ALC) the year 1963 identified by the peak in ¹³⁷Cs at 27.1 m w.e. depth (32 m; Di Stefano et al., 2019) was used as a tie point, i.e. as the starting point for counting (Fig. 2a). Counting peaks of palynomorphs and rBC towards the surface and the bottom yield 34 layers in total (marked with an asterisk in Fig. 2). By assigning multiple years (three) to the layer of exceptionally high pollen and spore concentration at 12.2 m w.e. depth, the year 1986 identified by the second peak in ¹³⁷Cs at 6.6 m w.e. (Di Stefano et al., 2019) is perfectly matched. Continuing counting pollen and spores maxima all the way up to the glacier surface, a surface age of the core equal to 1993⁴⁰

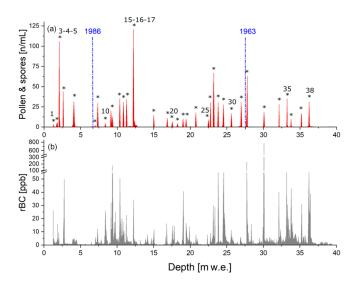


Figure 2. (a) Pollen and spores' (palynomorphs) concentration; (b) refractory black carbon (rBC) concentration in the ADA16 core. Blue lines indicate the ¹³⁷Cs horizons (Di Stefano et al., 2019), to which the absolute annual layer counting chronology is tied. Asterisks mark every peak of pollen and rBC considered to represent one or more years. Peaks are labelled starting from the top of the core with numbers from 1 to 38.

was derived. The three years of uncertainty thereby account for a potential error when also assigning three years to the second pollen-rich layer at 2.1 m w.e. depth. Although both palynomorph-rich layers are comparable in their concentration, some uncertainty is certainly justified also considering the fact that no exceptionally high peak in rBC was observed at this depth. In contrast to pollen production, anthropogenic rBC emissions show a downward trend beginning in the second half of the 20th century (Sigl et al., 2018), which might also explain the absence of an outstanding peak at 2.1 m w.e. depth.

In summary, the dating by ALC is very robust and strongly suggests the surface of the glacier to be considerably older than 2016, when the core was drilled. An age estimation for the bottom of the core cannot be inferred by ALC because both rBC and pollen concentrations were low below 36.3 m w.e. depth, corresponding to the year 1956.

3.2 ²¹⁰Pb record

The environmental radionuclide ²¹⁰Pb proved to be a crucial tool in the dating of temperate glaciers in the past (Kang et al., 2015; Pavlova et al., 2015; Kaspari et al., 2020; Gäggeler et al., 2020). Here, ²¹⁰Pb was used as a third, independent dating tool. The Adamello ²¹⁰Pb ice core profile did not show a clear exponential decrease in activity concentrations with increasing depth as it is typically observed in glacier ice (Supplement Fig. S2). This is usually observed because of the relation between an increase in age with depth and the radioactive decay of ²¹⁰Pb, however only in the typical

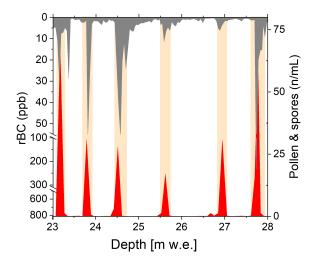


Figure 3. Zoom-in of a 5 m w.e. section of the palynomorphs (pollen and spores) and rBC records presented in Fig. 2, highlighting the synchronicity of their peak maxima and minima.

case of a close to constant initial ²¹⁰Pb activity concentration and fairly constant annual accumulation rates (Gäggeler et al., 2020). In the Adamello ice core, we further observed an unexpected high value of $692 \pm 31 \,\mathrm{mBq \, kg^{-1}}$ in the upmost sample, much higher than the mean annual activity of 86 mBq kg⁻¹ observed in freshly deposited snow on glaciers in the European Alps (Gäggeler et al., 2020). While the low values of around 10–40 mBq kg⁻¹ below the surface sample suggest that ^{210}Pb has already decayed (T1/2 = 22.3 a), indicating the ice at this depth to be already several decades old, the high value in the uppermost sample suggests enrichment of the particle-bound ²¹⁰Pb in the surface layer. The ADA16 ²¹⁰Pb record strongly resembles the ²¹⁰Pb profile of the nearby Silvretta (SI) ice core drilled in 2011 (SI, 2930 m a.s.l., Eastern Swiss Alps, Fig. 1). In the SI ice core, the 1963 nuclear bomb test horizon was identified by a peak in ³H found at 28.9 m w.e. depth (Pavlova et al., 2015). As shown in Fig. 5, the SI depth scale was shifted by -1.8 m w.e. to match this time marker observed in both cores. By doing so, a reasonable alignment of the two ²¹⁰Pb profiles was achieved, both showing a very similar, characteristic pattern. The SI dating - based on ALC combined with local mass balance data and independently verified by ²¹⁰Pb (Pavlova et al., 2015) - was thus directly transferred to the ADA16 ice core. The resulting chronology exactly matches the presumed 1986 ¹³⁷Cs peak and is in very close agreement with the ADA16 dating by ALC described in Sect. 3.1, especially for the period 1963-1986 (within a few years; see Fig. 5). This agreement and the resemblance of the ADA16 and SI ice core ²¹⁰Pb profiles show that accumulation rates at these two sites of relatively close proximity and similar altitudes are very comparable.

The chronology derived based on ²¹⁰Pb suggests that the surface ice at the Adamello drill site was formed in the

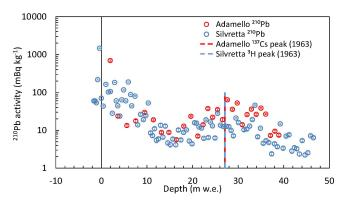


Figure 4. 210 Pb profiles of the ADA16 (on Adamello glacier) and Silvretta ice cores, aligned by shifting the Silvretta depth scale by -1.8 m w.e. to match the 1963 horizon observed in both cores.

year 1998 ± 3 . This agrees with the dating based on ALC (Sect. 3.1), again indicating a significant loss of annual layers at the glacier surface prior to the drilling date in 2016. Likewise, the high activity of $692 \, \mathrm{mBq \, kg^{-1}}$ measured in the uppermost sample can only be explained by enrichment in the surface layer. Assuming a mean annual surface activity of $86 \, \mathrm{mBq \, kg^{-1}}$ (see previous paragraph) and taking radioactive decay into account, this enrichment corresponds to the activity content of around 13 annual snow/firn layers being lost due to negative mass balance. This represents a lower limit, since $^{210}\mathrm{Pb}$ removal by drainage is likely but cannot be quantified.

4 Final Adamello chronology

The dating obtained with the three independent methods (ALC, ²¹⁰Pb, ¹³⁷Cs) is in excellent agreement. The agedepth relationship is particularly reliable in the period between 1963 and 1986, where the precision of the ALC can be evaluated in relation to the anchor points provided by the ¹³⁷Cs horizons, and where the ²¹⁰Pb timescale, which is tied to the 1963 ¹³⁷Cs peak only, freely matches the 1986 ¹³⁷Cs peak. Our results confirm previous findings that both palynomorphs (pollen and spores) and BC are not severely influenced by percolating meltwater and that pollen grains tend to accumulate on the ablation surface and are not easily vertically displaced (Pavlova et al., 2015; Festi et al., 2017). We further conclude that even in a glacier heavily affected by summer ablation like the Adamello, a reliable age-depth relationship can still be obtained when working with a combination of dating methods (Fig. 5). In the following the main results of this combined approach will be summarized.

Age of surface. The two, completely independent methods used to estimate the age of the surface layer delivered an age older than the drilling date of 2016 with 1993^{+0}_{-3} (ALC) and 1998 ± 3 (210 Pb), respectively. This points to the fact that a significant number of annual layers were lost due to negative

local mass balance in recent times. Based on the good agreement and our confidence in the dating, we can conclude that for about 20 years no net accumulation has been preserved at the drill site. As a matter of fact, the year 1998 also marks the beginning of a period of substantially more negative mass balance on the local Mandrone Glacier (Ranzi et al., 2010; Grossi et al., 2012) as well as generally in the Alpine region (Carturan et al., 2013; Huss et al., 2015). Our findings also confirm that the drilling site is likely located below the current ELA, as modelled by Žebre et al. (2021) for this sector of the Alps.

Age of bottom of the core. Since ALC cannot be applied below 36 m w.e. due to the low rBC and pollen concentrations, our chronology for that part solely relies on the 210 Pb timescale and reaches a maximum age of 1944 ± 6 .

Annual net accumulation rate for the period 1963–1986. As already discussed, our timescale is particularly reliable in the 24-year period between 1963 and 1986 corresponding to 20.45 m w.e., allowing one to infer an average annual net accumulation rate of $0.85 \,\mathrm{m\,w.e.}$ a⁻¹ $(0.9 \pm 0.03 \,\mathrm{m}\,\mathrm{w.e.}\,\mathrm{a}^{-1}$ if accounting for layer thinning; see next paragraph). This value is consistent with net accumulation rates at other nearby glaciers, like the Ortles $(0.85 \,\mathrm{m\,w.e.\,a^{-1}}\ 1963-2011;\ Gabrielli\ et\ al.,\ 2016)$ and the Silvretta Glacier (0.9 m w.e. a⁻¹ 1940–2010; Pavlova et al., 2015). Point mass balance reconstructions as derived here for the ADA16 drill site have particular value as they have been shown to reflect changes in climate better than total mass balance or terminus fluctuation (Vincent et al., 2017). Relatedly, it has also been shown that point mass balance changes can reveal clear regional consistencies, which might be of interest for future work in the framework of the comparison with data from the Ortles and Silvretta glaciers.

4.1 Modelling the age of Pian di Neve at bedrock

For an estimation of the potential age range accessible by the Adamello ice archive, the one-dimensional Dansgaard-Johnsen ice-flow model was applied (Dansgaard and Johnsen, 1969). For the resulting age-depth relationship estimate shown in Fig. 6, model parameters were as follows. Based on the bedrock depth determined by Picotti et al. (2017) using seismic measurements, the value for glacier thickness at the drill site was 265 ± 5 m (238 ± 4.5 m w.e.). The bottom shear zone thickness was assumed to be 15 % of the glacier thickness. This is slightly lower than the $\sim 20 \,\%$ typically observed for cold and polythermal high-elevation glaciers (e.g. Jenk et al., 2009; Uglietti et al., 2016; Gabrielli et al., 2016; Licciulli et al., 2020) but likely more reasonable for a temperate glacier (e.g. Kaspari et al., 2020). In any case, because constraining information from dated age horizons is lacking for the bottom part, a relatively large uncertainty of $\pm 10\%$ was assigned. With these parameter settings, the value for the annual accumulation rate was found by tuning for a best model fit to the dated 1986 and 1963

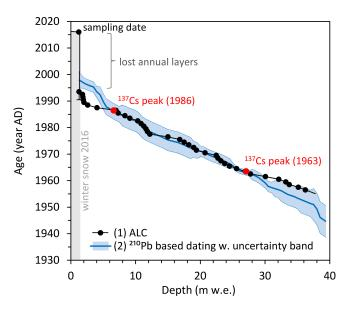


Figure 5. Synoptic graphic showing the ADA16 age–depth relationship independently derived from (1) ALC using pollen and rBC concentrations in combination with the distinct time markers from the nuclear accident of Chernobyl (1986) and the nuclear surface bomb testing maximum (1963) identified by peaks in ¹³⁷Cs activity and (2) based on ²¹⁰Pb (i.e. the age–depth scale with uncertainty of the Silvretta ice core transferred to ADA16; see text).

¹³⁷Cs horizons (least squares approach). The dating uncertainty and the uncertainties associated with the pre-set model parameters described above were employed to derive upperand lower-bound estimates (to transfer the uncertainty contribution from the uncertainty in ice thickness into age, relative depths were used).

The model provides us a best estimate of the mean annual accumulation rate at the ADA16 drill site for the period ~ 1946 to 1986 of 0.9 ± 0.03 m w.e. a^{-1} . However, the assumption of steady-state conditions and the complexity of bedrock geometry and glacial flow in the deepest part of high-alpine glaciers strongly limits a realistic modelling of strain rates (and thus age) for the deeper parts, even when using the most complex glaciological 3D ice-flow models. In our case, the derived model-based age-depth relationship uncertainty becomes increasingly high for the bottom part of the core. This is due to (i) the assumption of steady-state conditions in annual accumulation rates for the entire time period contained in the archive while (ii) lacking data for constraint in the deeper/older part (i.e. below 46 m). Despite that, the derived estimate is still sufficient to reveal the potential of the site. The Adamello ice archive is very likely to cover the last 1000 years. Being contained in the major part of the total ice thickness, i.e. in about the upper 240 m of ice (\sim 220 m w.e.), a millennia-long record should be accessible in high resolution. Also, there is reasonable likelihood for a few thousand more years contained in the remaining $\sim 10\%$ of ice below the 240 m.

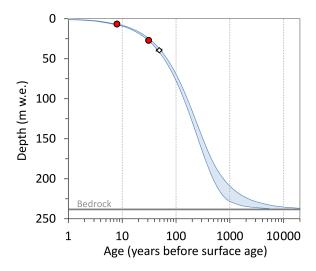


Figure 6. Model-based estimate of the age—depth relationship down to bedrock for the ADA16 drill site. Red dots show the 1986 and 1963 ¹³⁷Cs horizons used to fit the model. The estimated age for the bottom of the 46 m long ADA16 ice core is shown in addition (open diamond, not used for model tuning). The shaded area indicates the range of estimates as confined by the upper and lower uncertainty bounds (thin blue lines).

5 Conclusions

Thanks to a combination of methods we succeeded in building a reliable timescale for the 46 m deep Adamello ice core ADA16, using ALC based on pollen and rBC, as well as the radioactive decay of ²¹⁰Pb and time markers identified by maxima in ¹³⁷Cs. According to the chronology we propose, the ADA16 ice core covers a period of about 50 years from ~ 1944 to 1993 CE. For the period 1963–1986 an average annual net accumulation rate of 0.9 ± 0.03 m w.e. a^{-1} could be determined. On the other hand, no accumulation was preserved for about the last 20 years at the Adamello 2016 drilling site on Pian di Neve (Italian Alps), as indicated by all approaches used to estimate the age of the surface, yielding an age older than the drilling date of 2016. This result is consistent with previous studies on mass balance in the region and suggests that the coring site is currently located below the ELA. The lack of retained accumulation across the former accumulation zone indicates a glacier that is at high risk of collapsing under sustained warming conditions (Pelto, 2010). Our results undoubtedly highlight the fact that recent warming does not only compromise signal preservation, but can also lead to severe loss of glacier surface mass, even at high altitude. The removal of annual accumulation layers prevents the use of the drilling date as an anchor point for annual layer counting. Here, we demonstrated that establishing a chronology is nevertheless possible when using tracers in particulate form (pollen and spores, BC) or attached to particles (²¹⁰Pb), as they show to be least affected by melting. Finally, our results are encouraging for optimism that at least some climatic and environmental signal could still be preserved, particularly in the deeper, potentially colder layers of the Adamello glacier. The estimate, based on an ice-flow modelling approach, potentially reaches an age of several thousand years. In these terms, our study becomes relevant on a global scale, as it opens new perspectives on studying temperate glaciers and their potential as environmental and climatic palaeoarchives.

Data availability. The underlying data are available at https://doi.org/10.13140/RG.2.2.22017.17763 (Festi et al., 2021).

Supplement. The supplement related to this article is available online at: https://doi.org/10.5194/tc-15-4135-2021-supplement.

Author contributions. DF performed pollen analyses on the ice and provided the pollen ALC together with KO. TMJ and MS were responsible for BC and Pb-210 analyses and building the relative agedepth model. VM was leader of the drilling campaign and coordinated ice core processing and cutting, as well as density measurements. All authors contributed actively to writing the manuscript.

Competing interests. The authors declare that they have no conflict of interest.

Disclaimer. Publisher's note: Copernicus Publications remains neutral with regard to jurisdictional claims in published maps and institutional affiliations.

Acknowledgements. This work is a contribution to the project CALICE - Calibrating Biodiversity in Glacier Ice, a multidisciplinary programme between the University of Innsbruck, the Free University of Bozen-Bolzano, and the Fondazione Edmund Mach in San Michele, funded by the EVTZ/Austrian Science Fund (IPN 57-B22). This is the CALICE project publication no. 2. We would like to thank all members of the CALICE scientific consortium, especially those who helped during the coring activities and the processing of the ice core. We are grateful to the ENEA drilling team and the Alpine guide Nicola Viotti (Guide Alpine Valsusa) for their excellent work during the coring campaign. Drilling has been possible thanks to a specific grant (POLLice) to FEM (Fondazione Edmund Mach) from the Autonomous Province of Trento (PAT) and logistic support (helicopter flights) provided by Ernesto Sanutuliana. Eurocold Lab activities were partially funded by the Italian Regional Affair Ministry. We would like to also thank the MUSE – Museum of Science of Trento for its support, in particular Christian Casarotto and Elena Bertoni. Finally, a special thanks goes to Marco Filipazzi and Giovanni Baccolo for their precious assistance in processing the ice core samples at the Eurocold Facility, to Silvia Köchli from PSI for ²¹⁰Pb sample processing, as well as to Dimitri Osmont, Anja Eichler, Sabina Brütsch, and Susanne Haselbeck from PSI for rBC analysis.

Financial support. This research has been supported by the European Grouping of Territorial Cooperation/Austrian Science Fund (grant no. IPN 57-B22).

Review statement. This paper was edited by Delphine Lannuzel and reviewed by Pascal Bohleber, Mauri Pelto, Roberta Pini, and one anonymous referee.

References

- Avak, S. E., Schwikowski, M., and Eichler A.: Impact and implications of meltwater percolation on trace element records observed in a high-Alpine ice core, J. Glaciol., 64, 877–886, https://doi.org/10.1017/jog.2018.74, 2018.
- Avak, S. E., Trachsel, J. C., Edebeli, J., Brütsch, S., Bartels-Rausch, T., Schneebeli, M., Schwikowski M., and Eichler A.: Meltinduced fractionation of major ions and trace elements in an Alpine snowpack, Journal of Geophysical Research: Earth Surface, 124, 1647–1657, https://doi.org/10.1029/2019JF005026, 2019.
- Bocchiola, D. and Diolaiuti, G.: Evidence of climate change within the Adamello glacier of Italy, Theor. Appl. Climatol., 100, 351–369, https://doi.org/10.1007/s00704-009-0186-x, 2010.
- Carturan, L., Baroni, C., Becker, M., Bellin, A., Cainelli, O., Carton, A., Casarotto, C., Dalla Fontana, G., Godio, A., Martinelli, T., Salvatore, M. C., and Seppi, R.: Decay of a long-term monitored glacier: Careser Glacier (Ortles-Cevedale, European Alps), The Cryosphere, 7, 1819–1838, https://doi.org/10.5194/tc-7-1819-2013, 2013.
- Dansgaard, W. and Johnsen, S. J.: A flow model and a time scale for the ice core from Camp Century, Greenland, J. Glaciol., 8, 215–223, 1969.
- Di Stefano, E., Clemenza, M., Baccolo, G., Delmonte, B., and Maggi, V.: Cs contamination in the Adamello glacier: Improving the analytical method, J. Environ. Radioact., 208–209, 106039, https://doi.org/10.1016/j.jenvrad.2019.106039, 2019.
- Eichler, A., Schwikowski, M., Gaggeler, H. W., Furrer, V., Synal, H. A., Beer, J., Saurer, M., and Funk, M.: Glaciochemical dating of an ice core from upper Grenzgletscher (4200 m a.s.l.), J. Glaciol., 46, 507–515, 2000.
- Eichler, A., Schwikowski, M., and Gäggeler, H. W.: Meltwater-induced relocation of chemical species in Alpine firn, Tellus B, 53, 192–203, https://doi.org/10.3402/tellusb.v53i2.16575, 2001.
- Festi, D., Kofler, W., Bucher, E., Carturan, L., Mair, V., Gabrielli, P., and Oeggl, K.: A novel pollen-based method to detect seasonality in ice cores: A case study from the Ortles glacier, South Tyrol, Italy, J. Glaciol., 61, 815–824, https://doi.org/10.3189/2015JoG14J236, 2015.
- Festi, D., Carturan, L., Kofler, W., dalla Fontana, G., de Blasi,
 F., Cazorzi, F., Bucher, E., Mair, V., Gabrielli, P., and Oeggl,
 K.: Linking pollen deposition and snow accumulation on the
 Alto dell'Ortles glacier (South Tyrol, Italy) for sub-seasonal

- dating of a firn temperate core, The Cryosphere, 11, 937–948, https://doi.org/10.5194/tc-11-937-2017, 2017.
- Festi, D., Kofler, W., and Oeggl, K.: Comments on Brugger and others (2018) "A quantitative comparison of microfossil extraction methods from ice cores.", J. Glaciol., 65, 344–346, https://doi.org/10.1017/jog.2019.10, 2019.
- Festi, D., Schwikowski, M., Maggi, V., Oeggl, K., and Jenk, T.: Dataset of pollen and spores concentration, refractory black carbon (rBC) concentration as well as Pb-210 activity concentration measured in the ADA16 ice core extracted from the Adamello glacier, Italy, Research Gate [data set], https://doi.org/10.13140/RG.2.2.22017.17763, 2021.
- Gabrielli, P., Carturan, L., Gabrieli, J., Dinale, R., Krainer, K., Hausmann, H., Davis, M., Zagorodnov, V. S., Seppi, R., Barbante, C., Dalla Fontana, G., and Thompson, L. G.: Atmospheric warming threatens the untapped glacial archive of Ortles mountain, South Tyrol, J. Glaciol., 56, 843–853, https://doi.org/10.3189/002214310794457263, 2010.
- Gabrielli, P., Barbante, C., Bertagna, G., Bertó, M., Binder, D., Carton, A., Carturan, L., Cazorzi, F., Cozzi, G., Dalla Fontana, G., Davis, M., De Blasi, F., Dinale, R., Dragà, G., Dreossi, G., Festi, D., Frezzotti, M., Gabrieli, J., Galos, S. P., Ginot, P., Heidenwolf, P., Jenk, T. M., Kehrwald, N., Kenny, D., Magand, O., Mair, V., Mikhalenko, V., Lin, P. N., Oeggl, K., Piffer, G., Rinaldi, M., Schotterer, U., Schwikowski, M., Seppi, R., Spolaor, A., Stenni, B., Tonidandel, D., Uglietti, C., Zagorodnov, V., Zanoner, T., and Zennaro, P.: Age of the Mt. Ortles ice cores, the Tyrolean Iceman and glaciation of the highest summit of South Tyrol since the Northern Hemisphere Climatic Optimum, The Cryosphere, 10, 2779–2797, https://doi.org/10.5194/tc-10-2779-2016, 2016.
- Gäggeler, H., Tobler, L., Schwikowski, M., and Jenk, T.: Application of the radionuclide 210Pb in glaciology an overview, J. Glaciol., 66, 447–456, https://doi.org/10.1017/jog.2020.19, 2020.
- Gäggeler, H. W., von Gunten, H., Rossler, E., Oeshger, H., and Schotterer, U.: 210Pb- dating of cold alpine firn/ice cores from Colle Gnifetti, Switzerland, J. Glaciol., 29, 165–177, https://doi.org/10.3189/S0022143000005220, 1983.
- Grossi, G., Caronna, P., and Ranzi, R.: Hydrologic vulnerability to climate change of the Mandrone glacier (Adamello-Presanella group, Italian Alps), Adv. Water Resour., 55, 190–203, 2010.
- Huss, M., Dhulst, L., and Bauder, A.: New long-term mass-balance series for the Swiss Alps, J. Glaciol., 61, 551–562, https://doi.org/10.3189/2015JoG15J015, 2015.
- Jenk, T. M., Szidat, S., Bolius, D., Sigl, M., Gäggeler, H. W., Wacker, L., Ruff, M., Barbante, C., Boutron, C. F., and Schwikowski, M.: A novel radiocarbon dating technique applied to an ice core from the Alps indicating late Pleistocene ages, J. Geophys. Res., 114, D14305, https://doi.org/10.1029/2009JD011860, 2009.
- Kang, S., Wang, F., Morgenstern, U., Zhang, Y., Grigholm, B., Kaspari, S., Schwikowski, M., Ren, J., Yao, T., Qin, D., and Mayewski, P. A.: Dramatic loss of glacier accumulation area on the Tibetan Plateau revealed by ice core tritium and mercury records, The Cryosphere, 9, 1213–1222, https://doi.org/10.5194/tc-9-1213-2015, 2015.
- Kaspari, S. D., Pittenger, D., Jenk, T. M., Morgenstern, U., Schwikowski, M., Buenning, N., and Stott, L.: Twentieth century black carbon and dust deposition on South Cascade

- Glacier, Washington State, USA, as reconstructed from a 158-m-long ice core, J. Geophys. Res-Atmos., 125, e2019JD031126, https://doi.org/10.1029/2019JD031126, 2020.
- Lavanchy, V. M. H., Gäggeler, H. W., Nyeki, S., and Baltensperger, U.: Elemental carbon (EC) and black carbon (BC) measurements with a thermal method and an aethalometer at the high-alpine research station Jungfraujoch, Atmos. Environ., 33, 2759–2769, 1999.
- Licciulli, C., Bohleber, P., Lier, J., Gagliardini, O., Hoelzle, M., and Eisen, O.: A full Stokes ice-flow model to assist the interpretation of millennial-scale ice cores at the high-Alpine drilling site Colle Gnifetti, Swiss/Italian Alps, J. Glaciol., 66, 35–48, https://doi.org/10.1017/jog.2019.82, 2020.
- Maragno, D., Diolaiuti, G., D'agata, C., Mihalcea, C., Bocchiola, D., Bianchi, J. E., Riccardi, A., and Smiraglia, C.: New evidence from Italy (Adamello Group, Lombardy) for analysing the ongoing decline of Alpine glaciers, Geogr. Fis. Din. Quat., 32, 31–39, 2009.
- Nakazawa, F.: Application of pollen analysis to dating of ice cores from lower-latitude glaciers, J. Geophys. Res., 109, F04001, https://doi.org/10.1029/2004JF000125, 2004.
- Naftz, D. L., Klusman, R. W., Michel, R. L., Schuster, P. F., Ready, M. M., Taylor, H. E., Yanosky, T. M., and Mc-Connaughey, E. A.: Little Ice Age evidence from a south-central North American ice core, U.S.A., Arct. Alp. Res., 28, 35–41, https://doi.org/10.2307/1552083. 1996.
- Neff, P. D., Steig, E. J., Clark, D. H., McConnell, J. R., Pettit, E. C., and Menounos, B.: Ice-core net snow accumulation and seasonal snow chemistry at a temperate-glacier site: Mount Waddington, southwest British Columbia, Canada, J. Glaciol., 58, 1165–1175, https://doi.org/10.3189/2012JoG12J078, 2012.
- Osmont, D., Wendl, I. A., Schmidely, L., Sigl, M., Vega, C. P., Isaksson, E., and Schwikowski, M.: An 800-year high-resolution black carbon ice core record from Lomonosov-fonna, Svalbard, Atmos. Chem. Phys., 18, 12777–12795, https://doi.org/10.5194/acp-18-12777-2018, 2018.
- Pavlova, P. A., Jenk, T. M., Schmid, P., Bogdal, C., Steinlin, C., and Schwikowski, M.: Polychlorinated biphenyls in a temperate Alpine glacier: effect of percolating meltwater on their distribution in glacier ice, Environ. Sci. Technol., 49, 14085–14091, https://doi.org/10.1021/acs.est.5b03303, 2015.
- Pelto, M. S.: Forecasting temperate alpine glacier survival from accumulation zone observations, The Cryosphere, 4, 67–75, https://doi.org/10.5194/tc-4-67-2010, 2010.
- Petzold, A., Ogren, J. A., Fiebig, M., Laj, P., Li, S.-M., Baltensperger, U., Holzer-Popp, T., Kinne, S., Pappalardo, G., Sugimoto, N., Wehrli, C., Wiedensohler, A., and Zhang, X.-Y.: Recommendations for reporting "black carbon" measurements, Atmos. Chem. Phys., 13, 8365–8379, https://doi.org/10.5194/acp-13-8365-2013, 2013.
- Picotti, S., Francese, R., Giorgi, M., Pettenati, F., and Carcione, J. M.: Estimation of glacier thicknesses and basal properties using the horizontal-to-vertical component spectral ratio (HVSR) technique from passive seismic data, J. Glaciol., 63, 229–248, https://doi.org/10.1017/jog.2016.135, 2017.
- Ranzi, R., Grossi, G., Gitti, A., and Taschner, S.: Energy and mass balance of the Mandrone glacier (Adamello, Central Alps), Geogr. Fis. Din. Quat., 33, 45–60, 2010.

- Schwarz, J. P., Gao, R. S., Fahey, D. W., Thomson, D. S., Watts, L. A., Wilson, J. C., Reeves, J. M., Darbeheshti, M., Baumgardner, D. G., Kok, G. L., Chung, S. H., Schulz, M., Hendricks, J., Lauer, A., Karcher, B., Slowik, J. G., Rosenlof, K. H., Thompson, T. L., Langford, A. O., Loewenstein, M., and Aikin, K. C.: Single-particle measurements of midlatitude black carbon and light-scattering aerosols from the boundary layer to the lower stratosphere, J. Geophys. Res., 111, D16207, https://doi.org/10.1029/2006JD007076, 2006.
- Sigl, M., Abram, N. J., Gabrieli, J., Jenk, T. M., Osmont, D., and Schwikowski, M.: 19th century glacier retreat in the Alps preceded the emergence of industrial black carbon deposition on high-alpine glaciers, The Cryosphere, 12, 3311–3331, https://doi.org/10.5194/tc-12-3311-2018, 2018.
- Smiraglia, C. and Diolaiuti G.: The New Italian Glacier Inventory, Bergamo Publ., 400 pp., 2015.
- Stephens, M., Turner, N., and Sandberg, J.: Particle identification by laser-induced incandescence in a solid-state laser cavity, Appl. Optics, 42, 3726–3736, https://doi.org/10.1364/AO.42.003726, 2003
- Takeuchi, N., Sera, S., Fujita, K., Aizen, V. B., and Kubota, J.: Annual layer counting using pollen grains of the Grigoriev ice core from the Tien Shan Mountains, central Asia, Arct. Antarct. Alp. Res., 51, 299–312, https://doi.org/10.1080/15230430.2019.1638202, 2019.
- Uglietti, C., Zapf, A., Jenk, T. M., Sigl, M., Szidat, S., Salazar, G., and Schwikowski, M.: Radiocarbon dating of glacier ice: overview, optimisation, validation and potential, The Cryosphere, 10, 3091–3105, https://doi.org/10.5194/tc-10-3091-2016, 2016.
- Vincent, C., Fischer, A., Mayer, C., Bauder, A., Galos, S. P., Funk, M., Thibert, E., Six, D., Braun, L., and Huss, M.: Common climatic signal from glaciers in the European Alps over the last 50 years, Geophys. Res. Lett., 44, 1376–1383, https://doi.org/10.1002/2016GL072094, 2017.
- von Gunten, H. R., Rössler, E., and Gäggeler, H.,: Dating of ice cores from Vernagtferner (Austria) with fission products and lead-210, Zeitschrift für Gletscherkunde und Glazialgeologie, 18, 37–45, hdl:10013/epic.38455.d001, 1982.
- Wendl, I. A., Menking, J. A., Färber, R., Gysel, M., Kaspari, S. D., Laborde, M. J. G., and Schwikowski, M.: Optimized method for black carbon analysis in ice and snow using the Single Particle Soot Photometer, Atmos. Meas. Tech., 7, 2667–2681, https://doi.org/10.5194/amt-7-2667-2014, 2014.
- Žebre, M., Colucci, R. R., Giorgi, F., Glasser, N. F., Racoviteanu, A. E., and Del Gobbo, C.: 200 years of equilibrium-line altitude variability across the European Alps (1901-2100), Clim. Dynam., 56, 1183–1201, https://doi.org/10.1007/s00382-020-05525-7, 2021.
- Zemp, M., Frey, H., Gärtner-Roer, I., Nussbaumer, S., Hoelzle, M., Paul, F., et al.: Historically unprecedented global glacier decline in the early 21st century, J. Glaciol., 61, 745–762, https://doi.org/10.3189/2015JoG15J017, 2015.
- Zhang, Q., Kang, S., Gabrielli, P., Loewen, M., and Schwikowski, M.: Vanishing high mountain glacial archives: challenges and perspectives, Environ. Sci. Technol., 49, 9499–9500, https://doi.org/10.1021/acs.est.5b03066, 2015.